



# Comune di Grazzanise

## *Provincia di Caserta*

### PIANO URBANISTICO COMUNALE

(Ai sensi della L.R. Campania 22.12.2004 n° 16)

***Integrazioni Luglio 2023***



**ALL. N° 3**

**INDAGINI ATTUALI: M.A.S.W.**

*Il geologo*  
*Dott.ssa Candida Salato*

*Data: 07/2023*

# M.A.S.W.-1

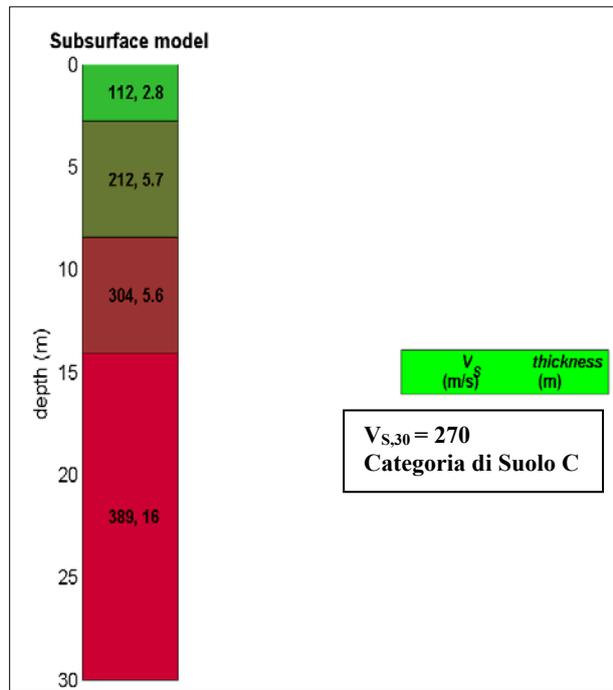
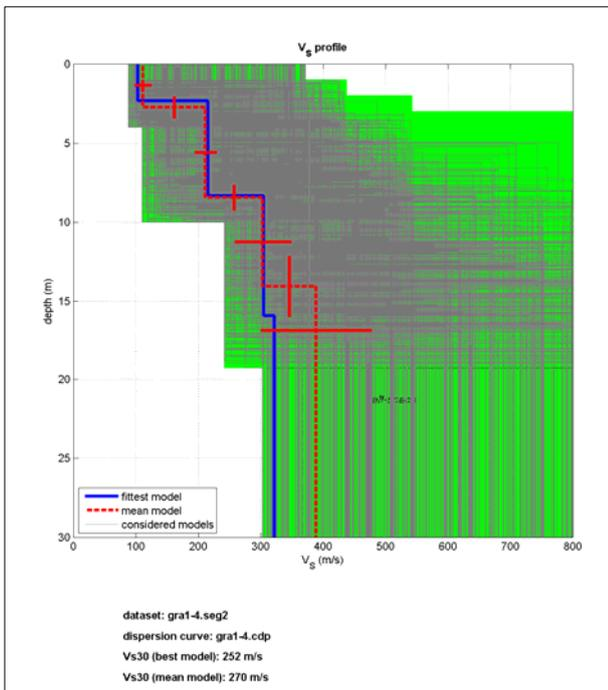
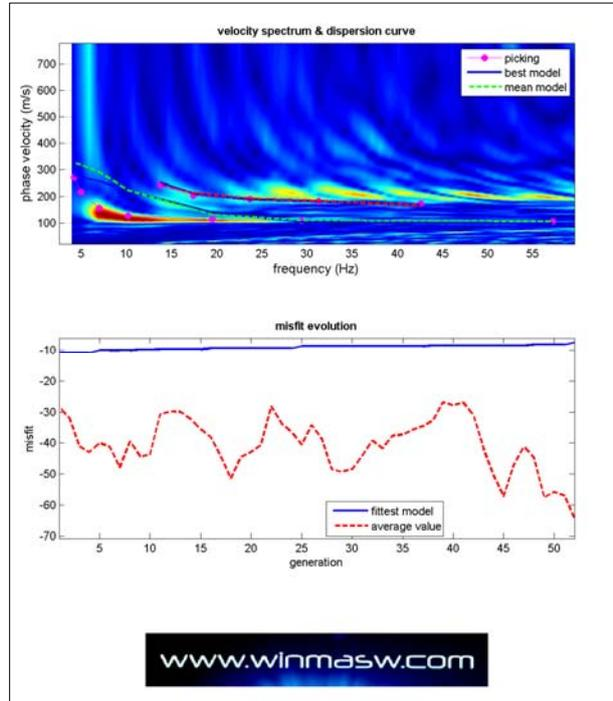
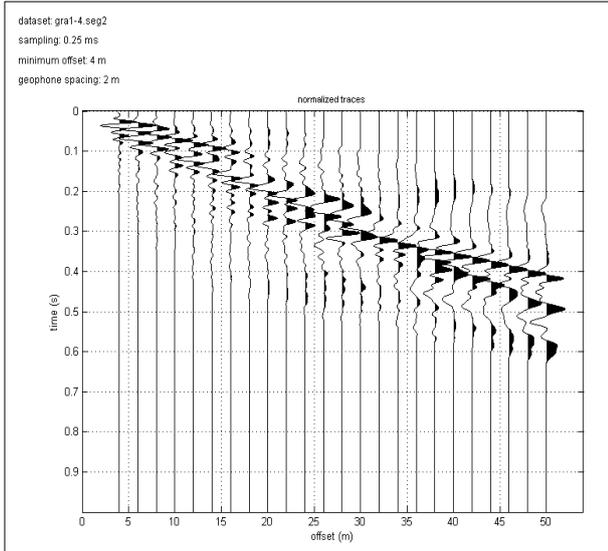


# M.A.S.W.-1

Coordinate  
geografiche

Lon. E 14.115634

Lat. N 41.115945°



## M.A.S.W.-2

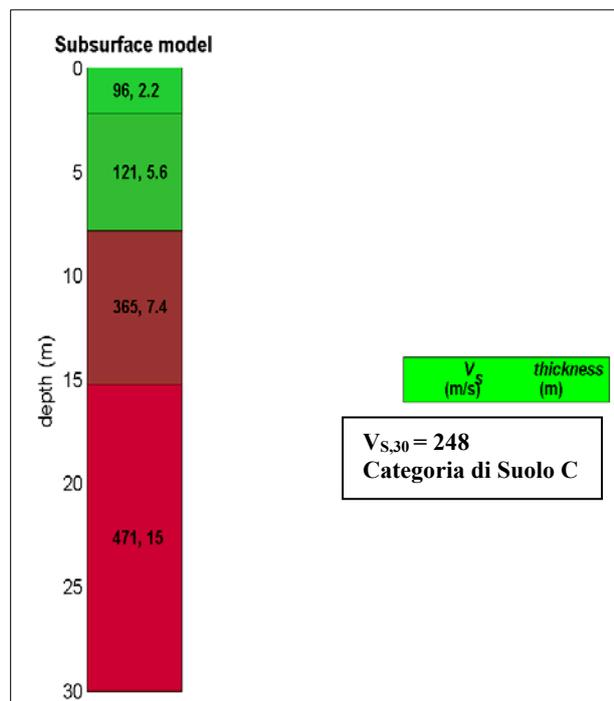
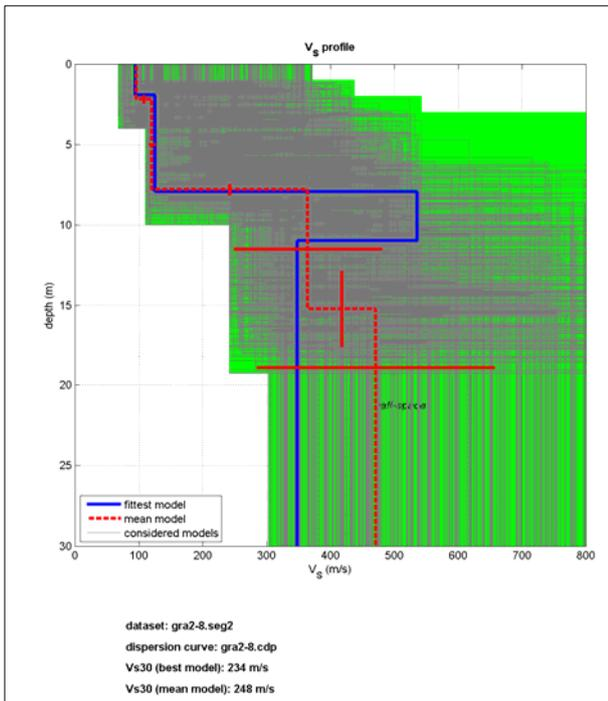
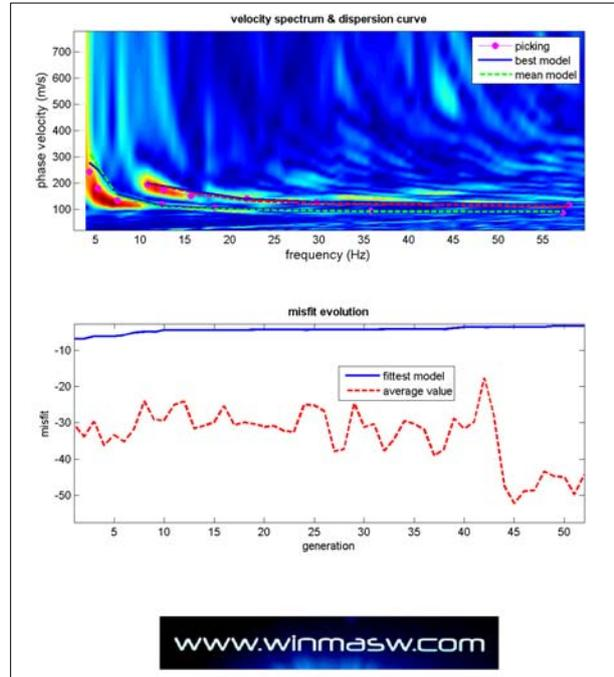
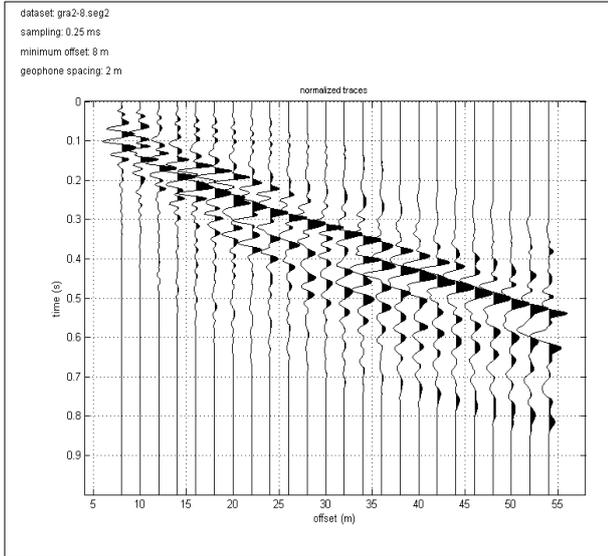


# M.A.S.W.-2

Coordinate  
geografiche

Lon. E 14.085239°

Lat. N 41.118963°



**M.A.S.W.-3**

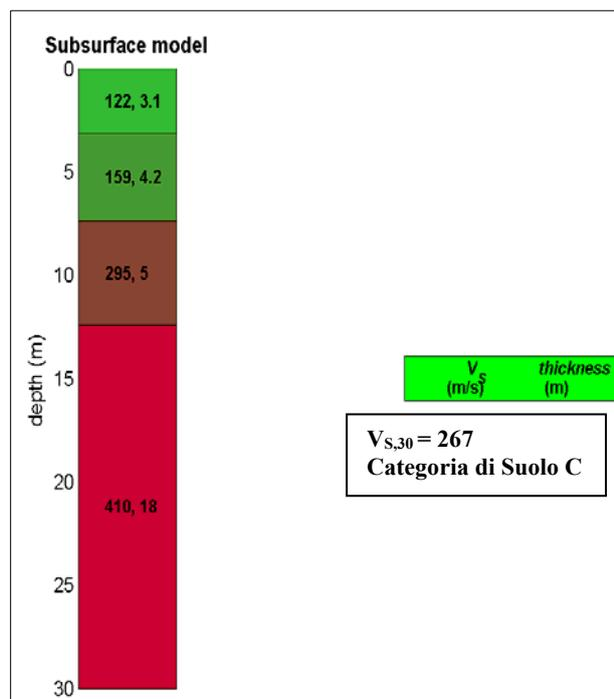
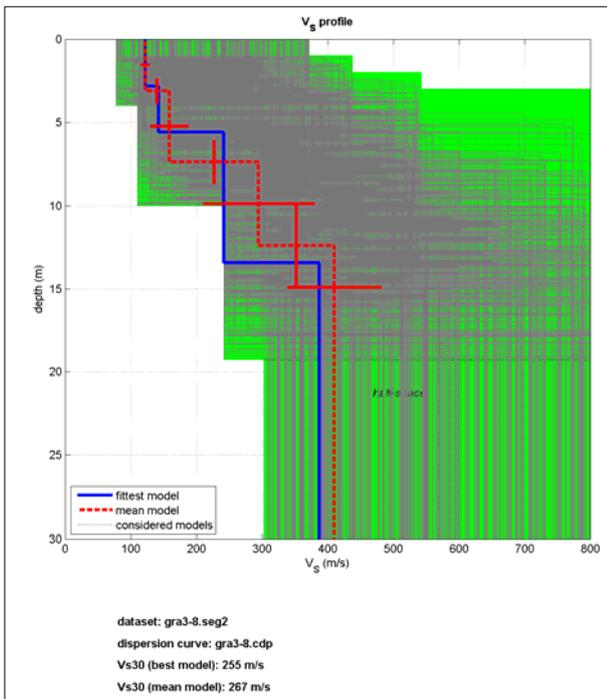
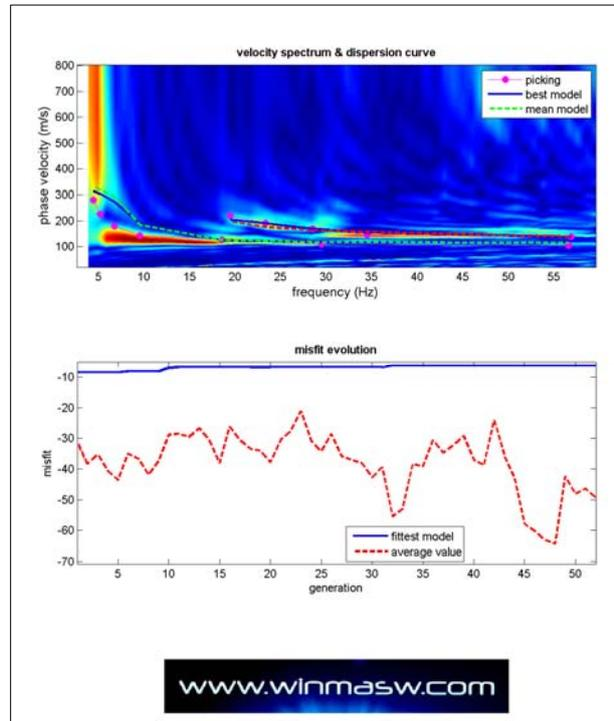
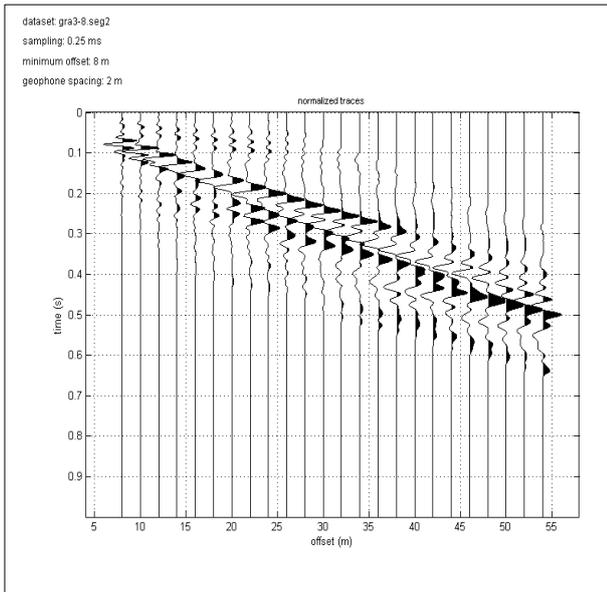


# M.A.S.W.-3

Coordinate  
geografiche

Lon. E 14.060122°

Lat. N 41.110481°



# M.A.S.W.-4

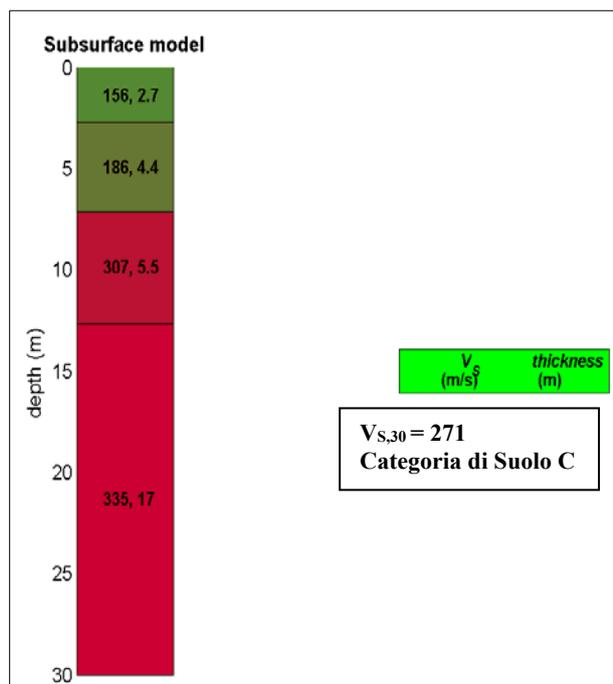
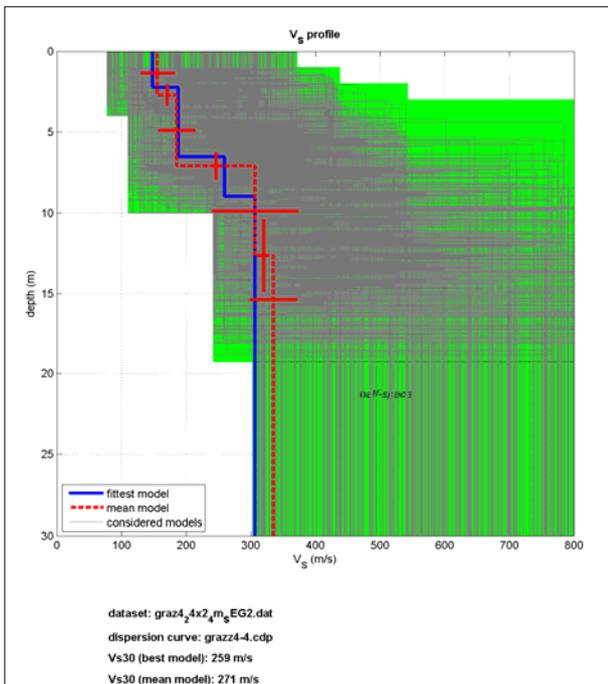
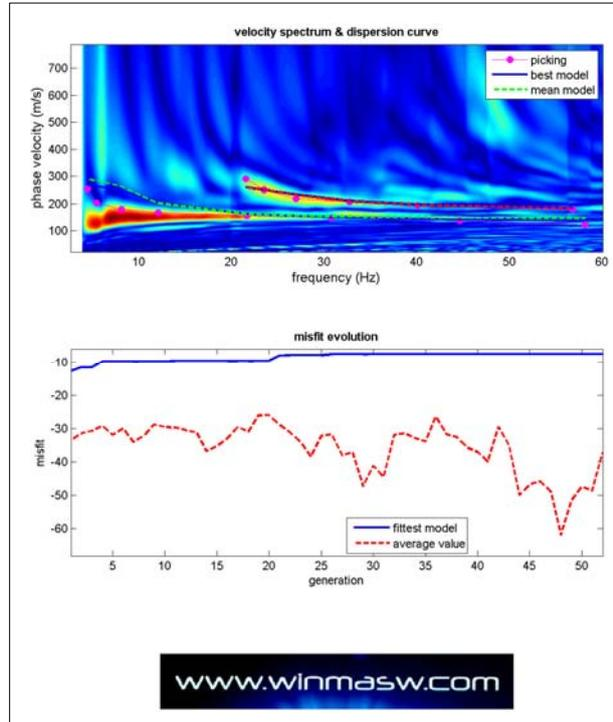
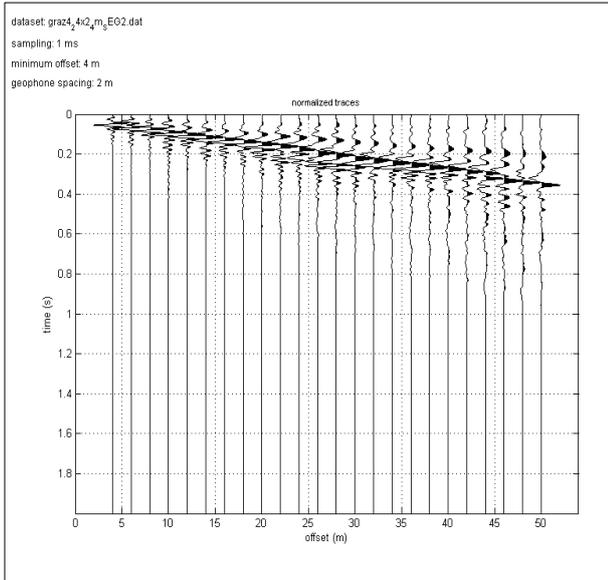


# M.A.S.W.-4

Coordinate  
geografiche

Lon. E 14.080638°

Lat. N 41.096404°



# M.A.S.W.-5

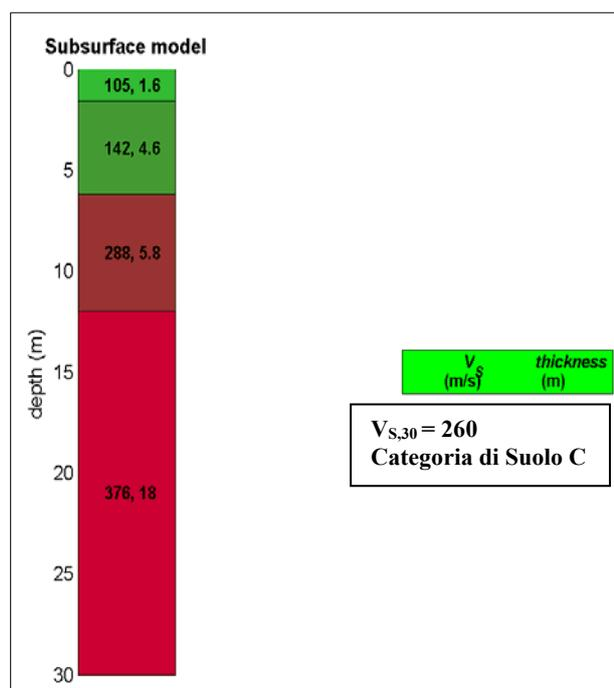
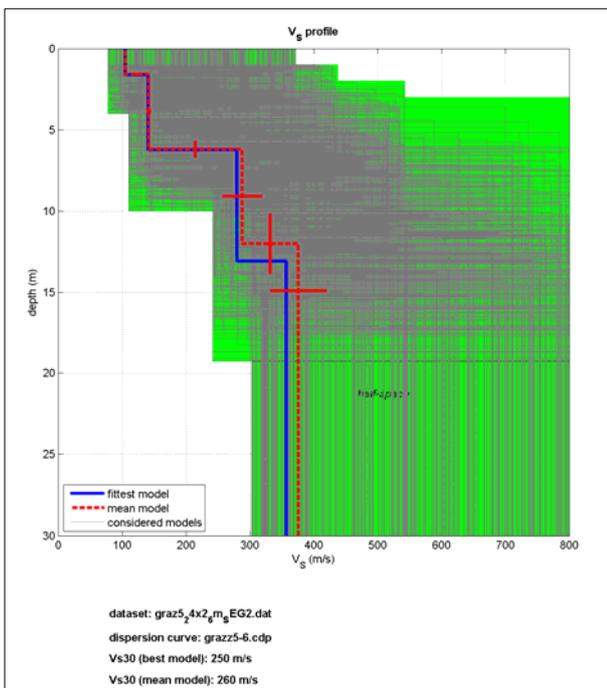
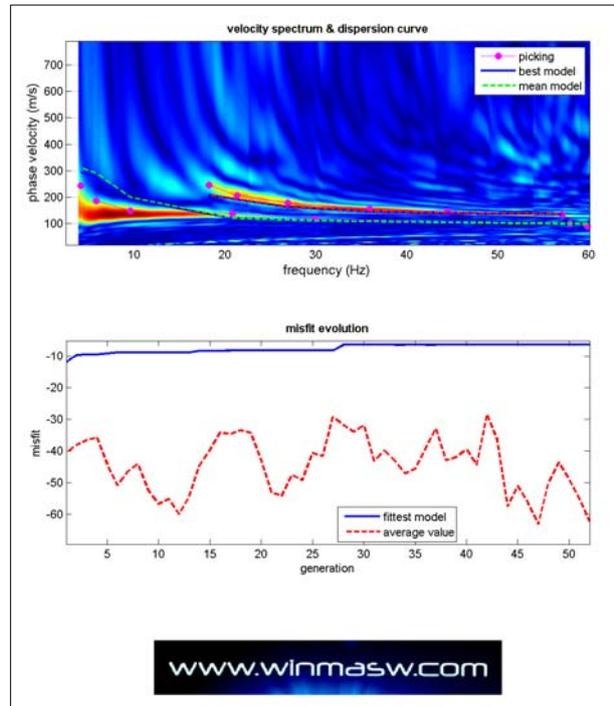
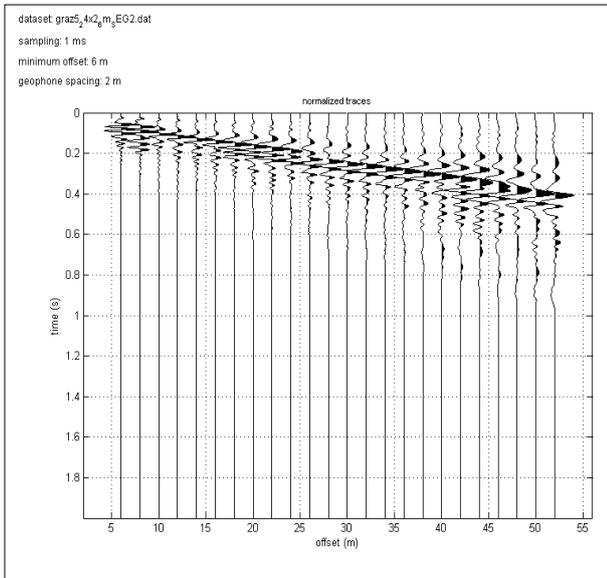


# M.A.S.W.-5

Coordinate  
geografiche

Lon. E 14.095587°

Lat. N 41.094963°



**M.A.S.W.-6**

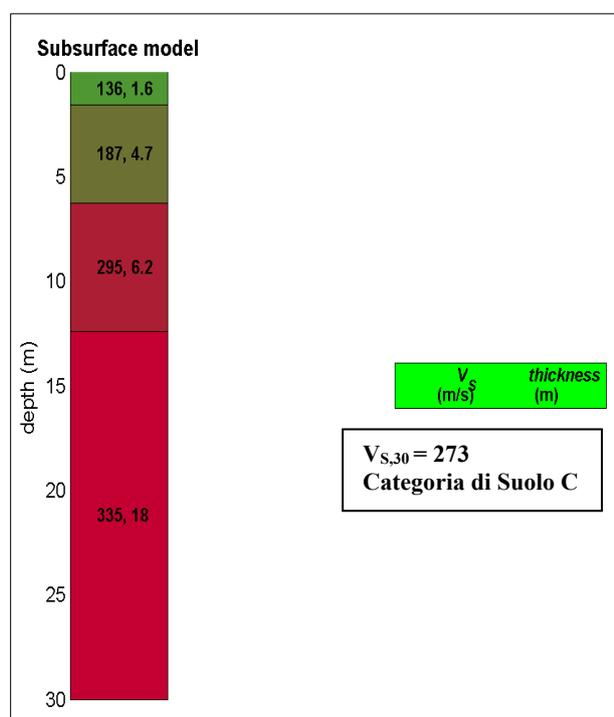
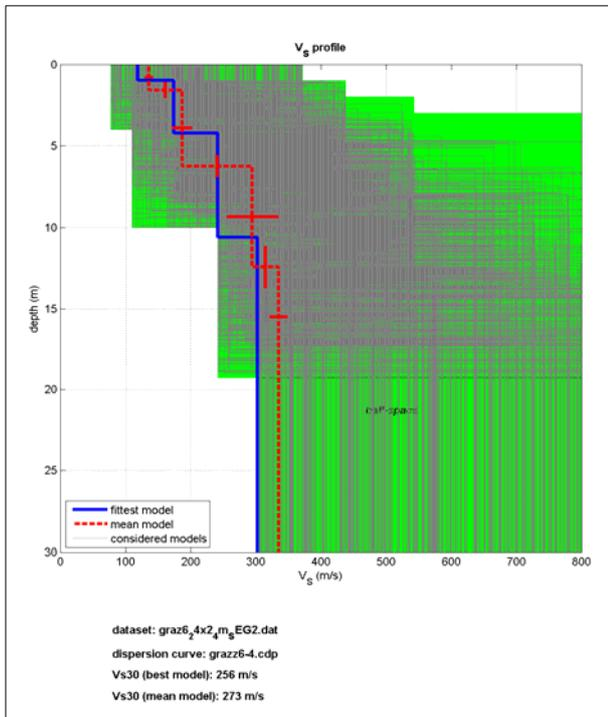
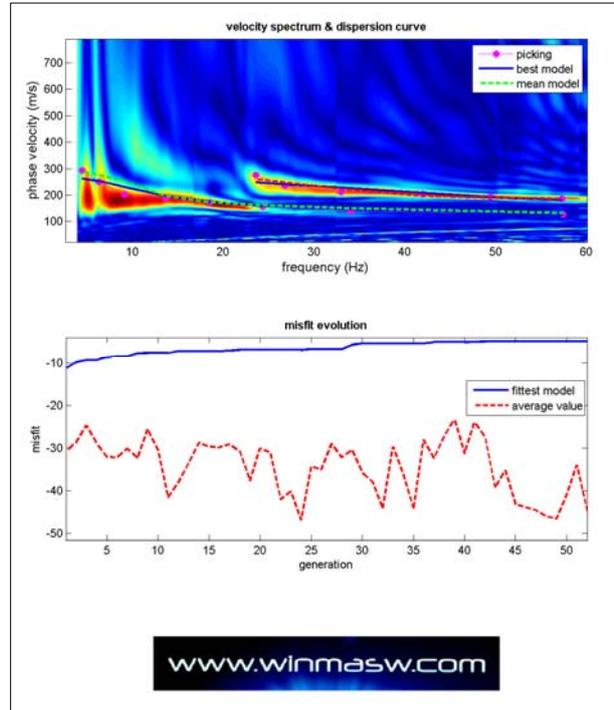
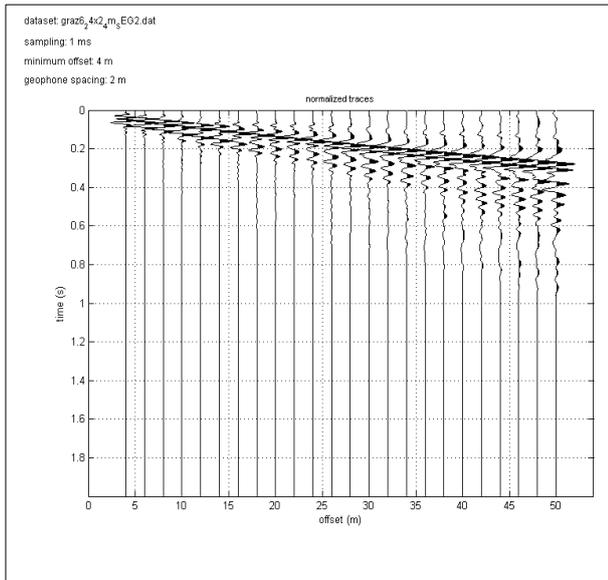


# M.A.S.W.-6

Coordinate  
geografiche

Lon. E 14.106562°

Lat. N 41.099487°



**M.A.S.W.-7**

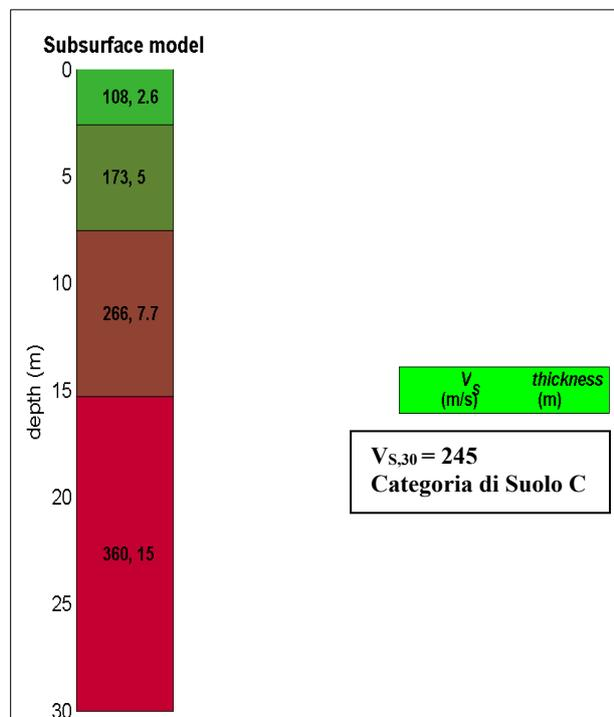
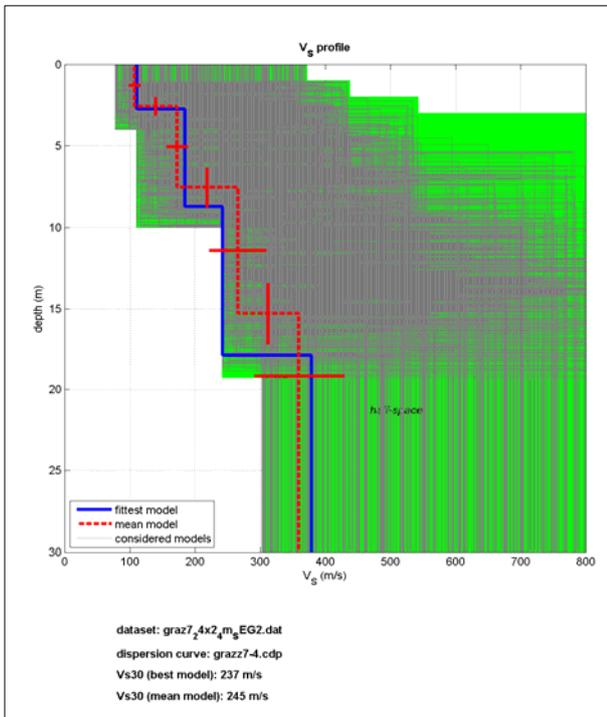
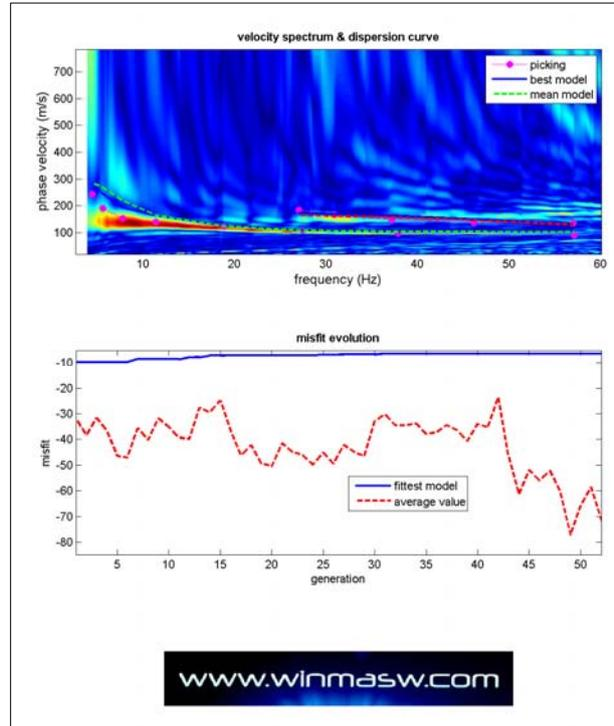
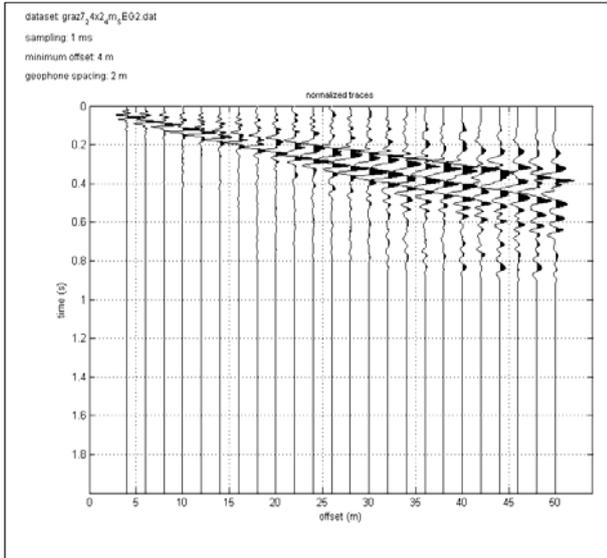


# M.A.S.W.-7

Coordinate  
geografiche

Lon. E 14.103795°

Lat. N 41.111938°



**M.A.S.W.-8**

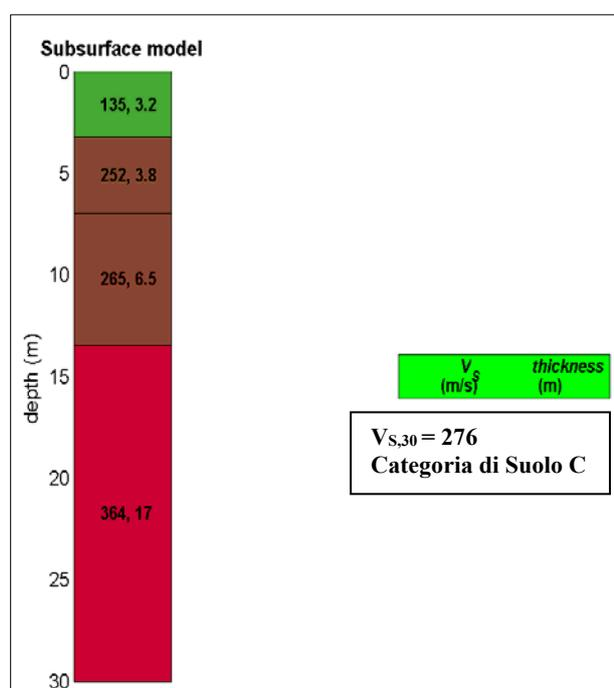
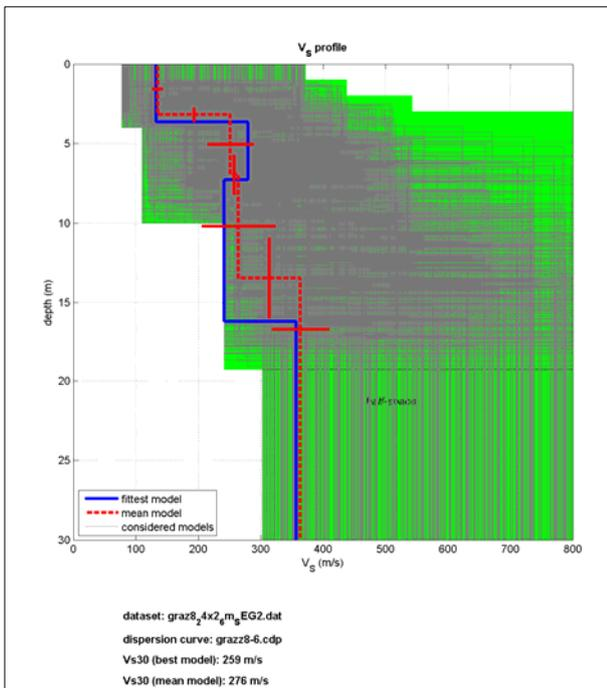
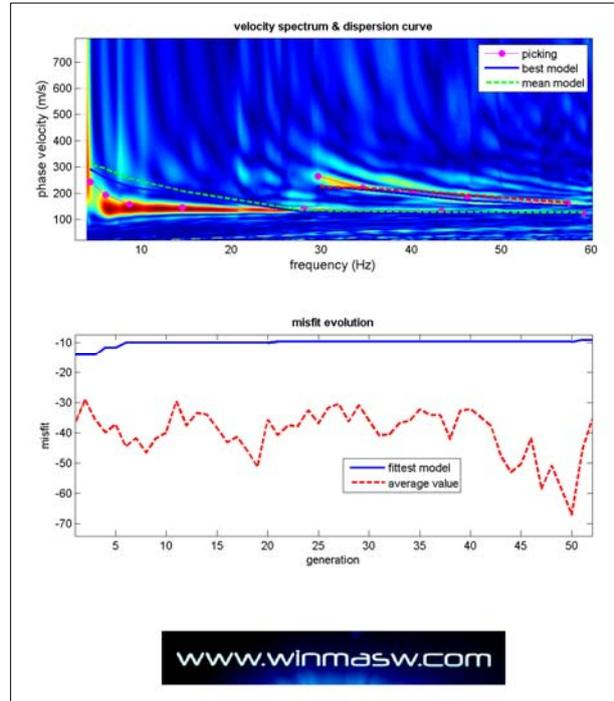
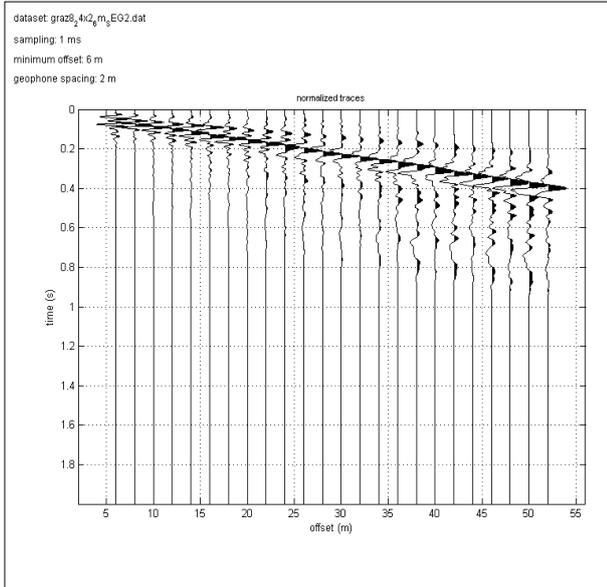


# M.A.S.W.-8


Coordinate  
geografiche

Lon. E 14.069553°

Lat. N 41.100814°



**M.A.S.W.-9**

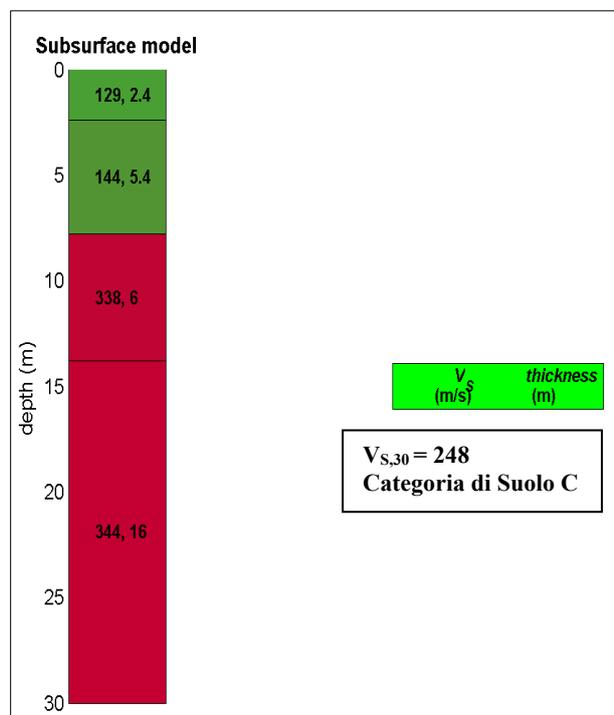
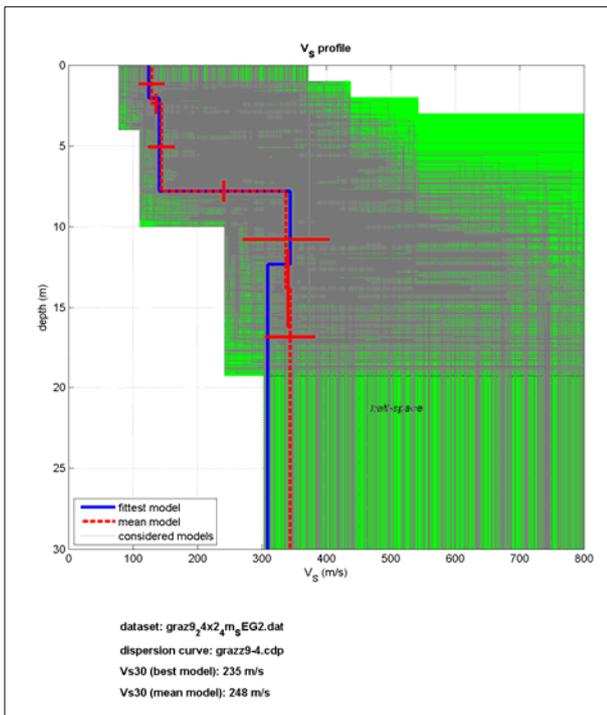
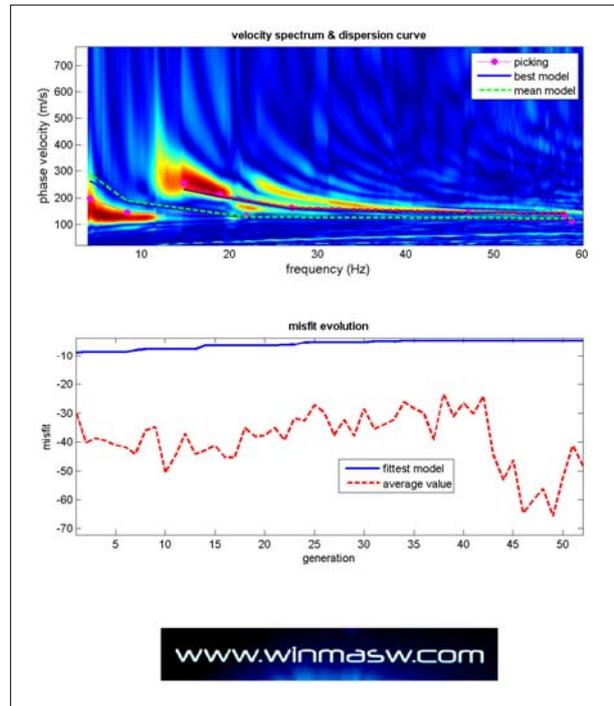
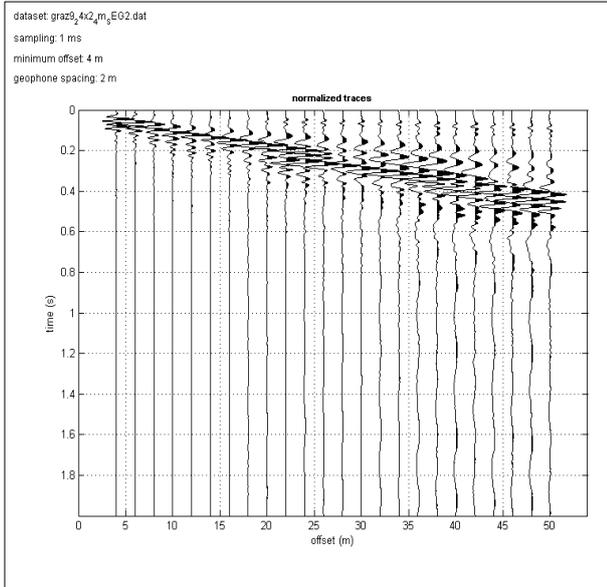


# M.A.S.W.-9

Coordinate  
geografiche

Lon. E 14.039769°

Lat. N 41.097422°



**M.A.S.W.-10**

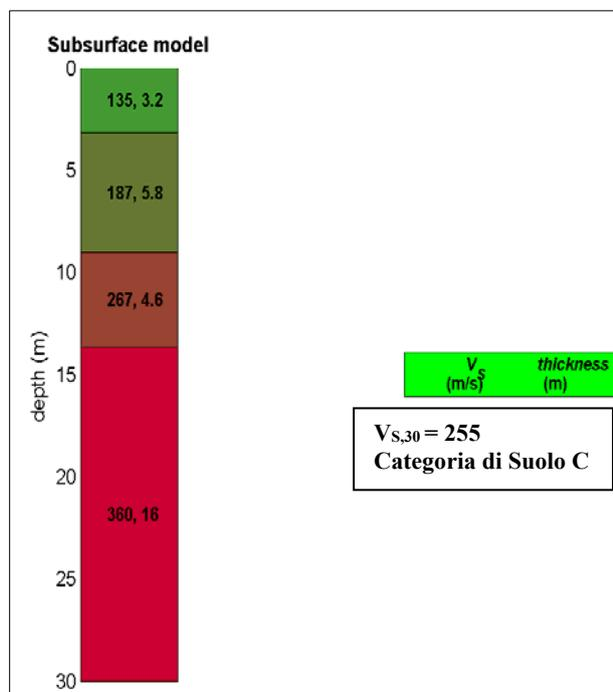
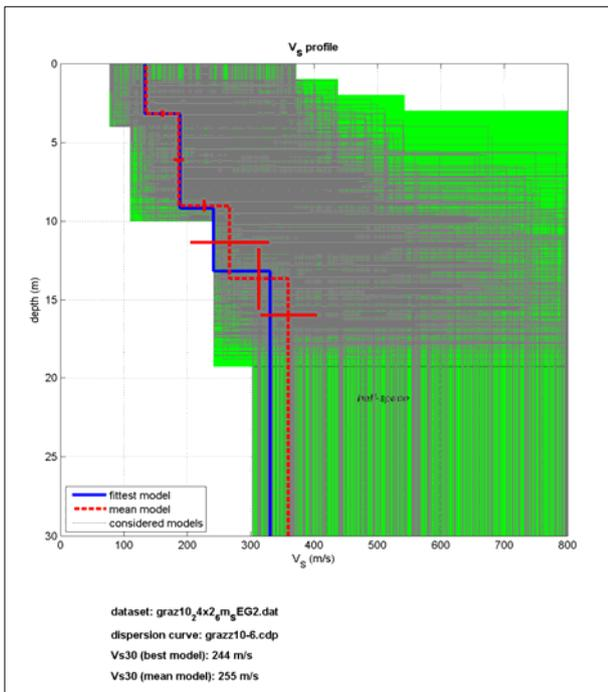
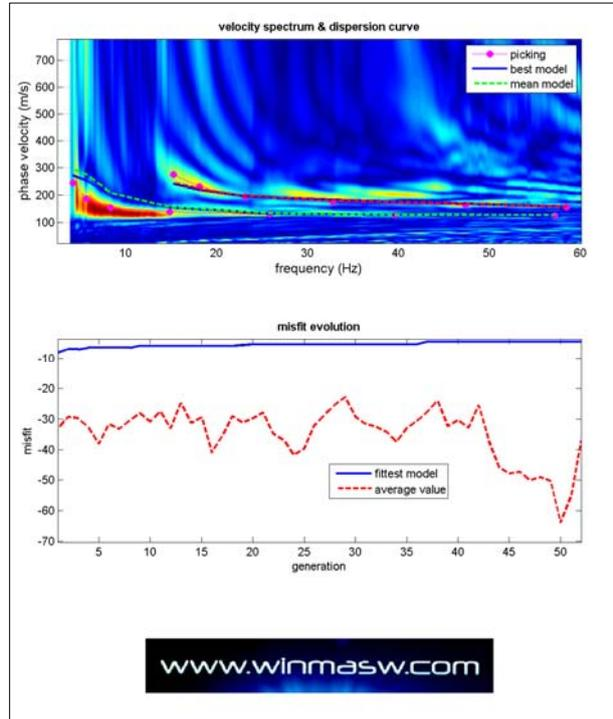
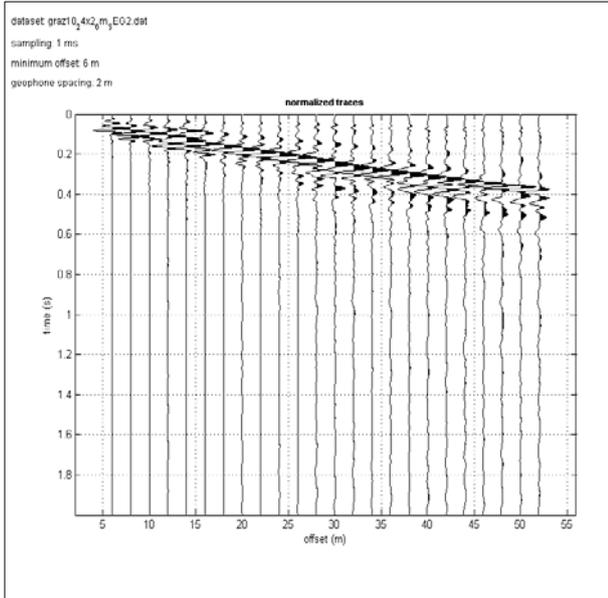


# M.A.S.W.-10

Coordinate  
geografiche

Lon. E 14.089014°

Lat. N 41.086696°



# M.A.S.W.-11

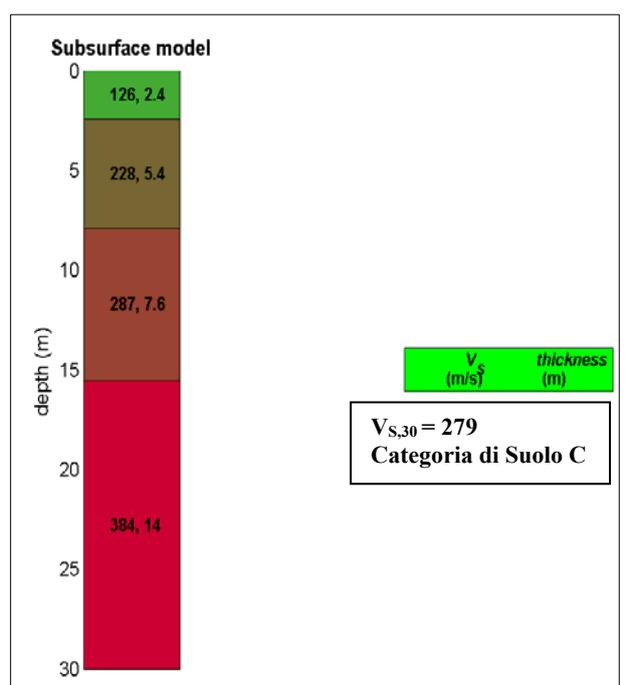
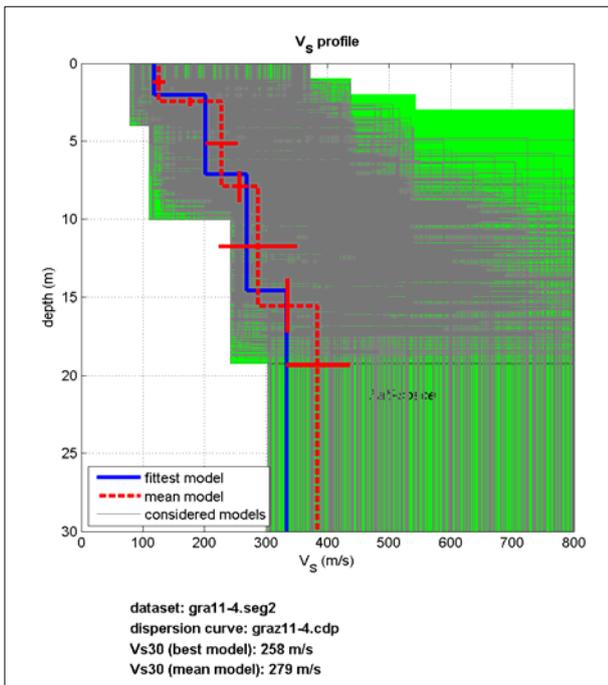
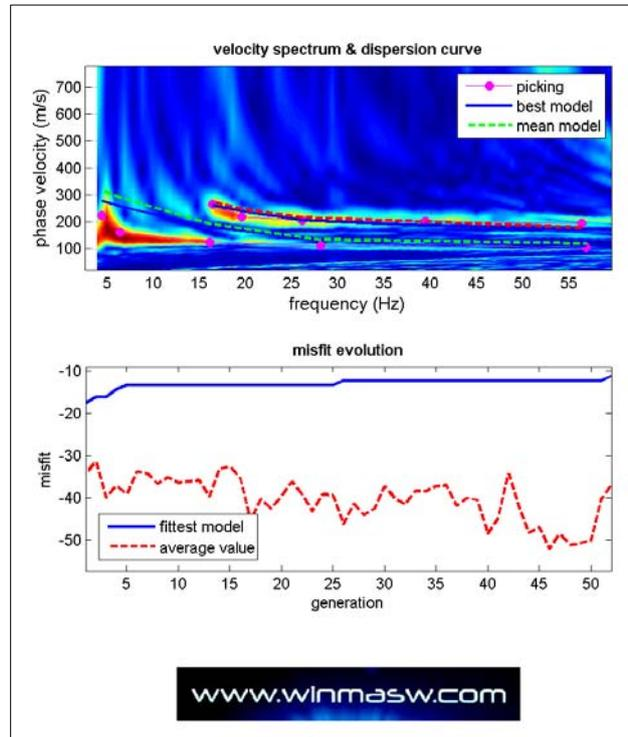
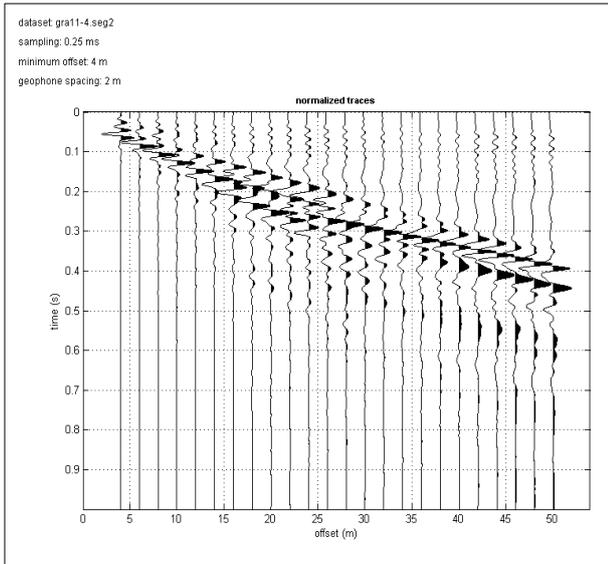


# M.A.S.W.-11


Coordinate  
geografiche

Lon. E 14.095490°

Lat. N 41.076830°



# M.A.S.W.-12

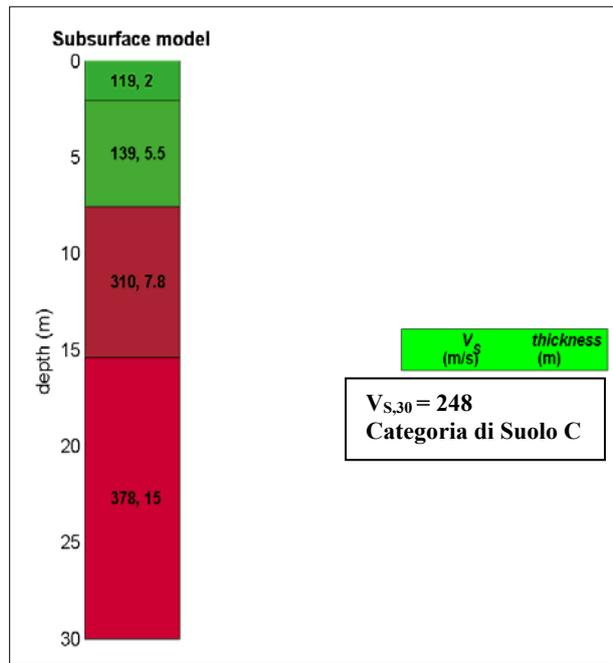
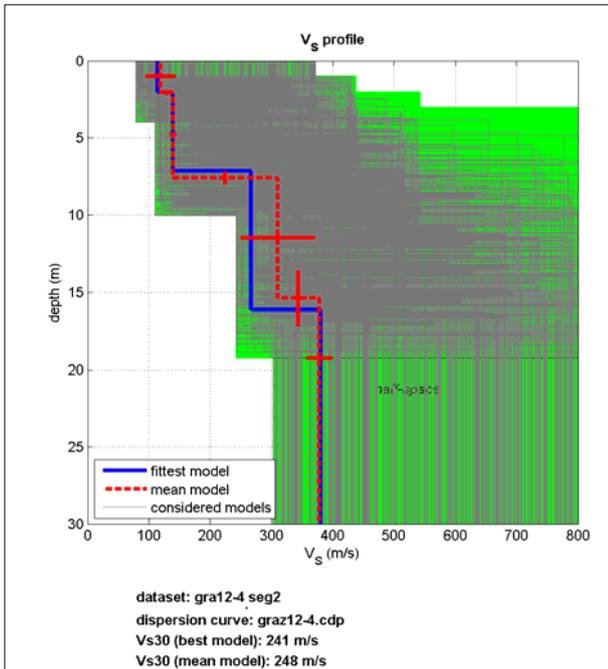
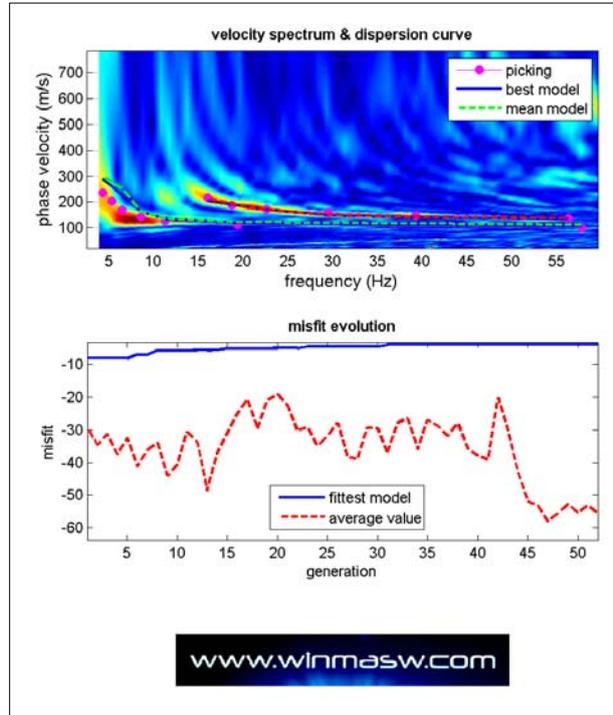
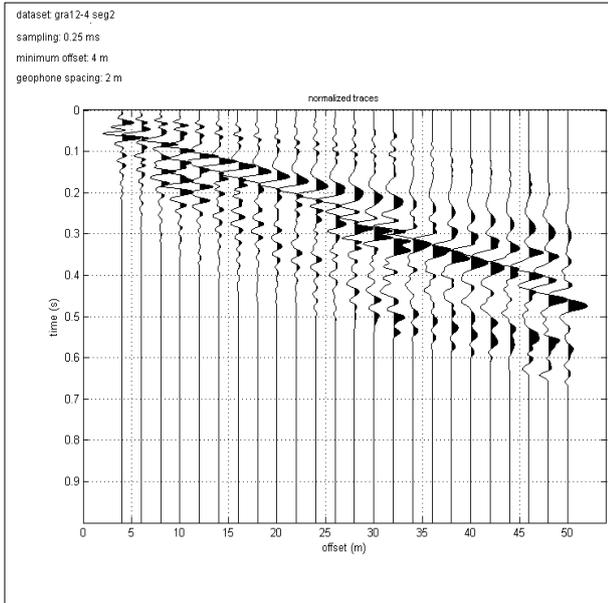


# M.A.S.W.-12

Coordinate  
geografiche

Lon. E 14.095670°

Lat. N 41.058810°



# M.A.S.W.-13

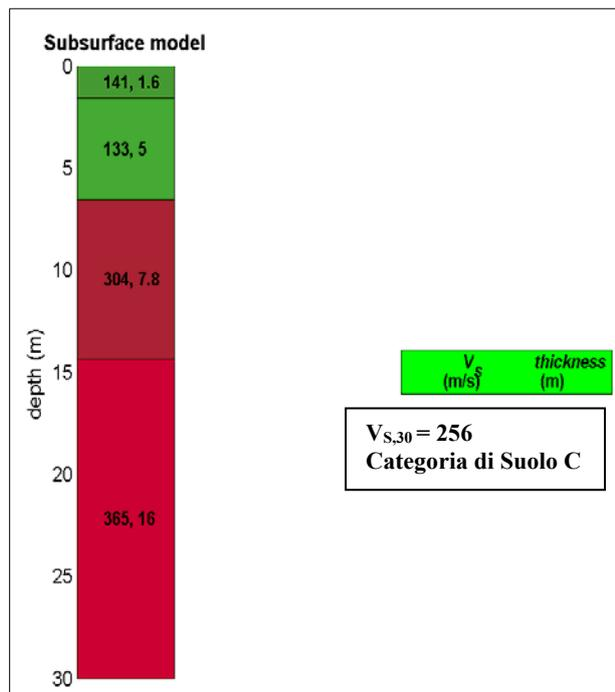
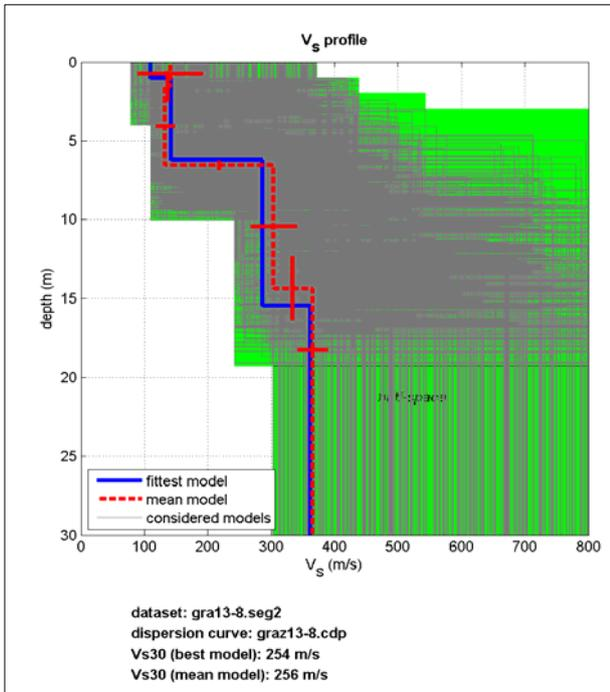
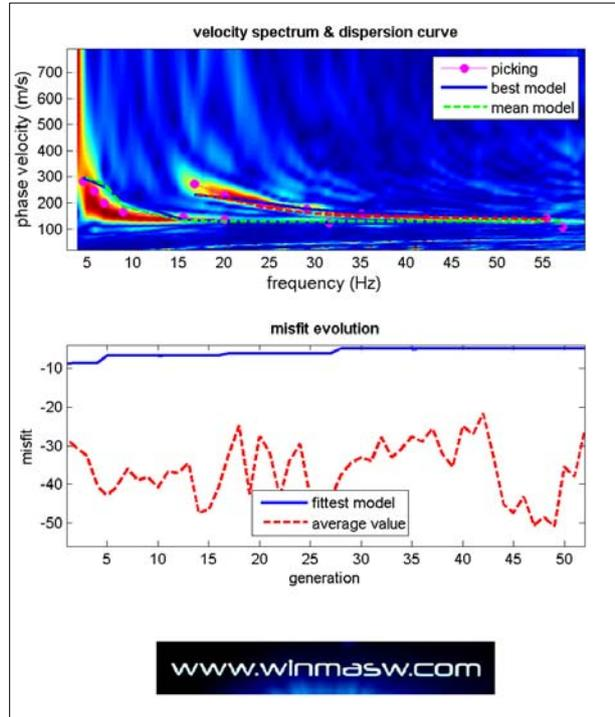
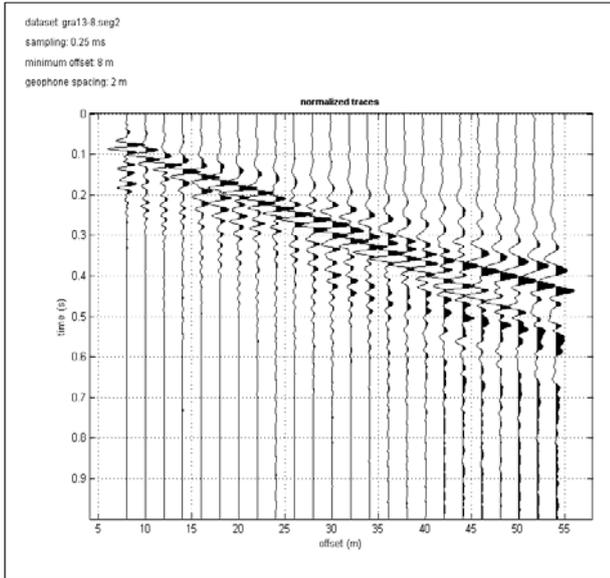


# M.A.S.W.-13

Coordinate  
geografiche

Lon. E 14.088840°

Lat. N 41.052990°



**M.A.S.W.-14**

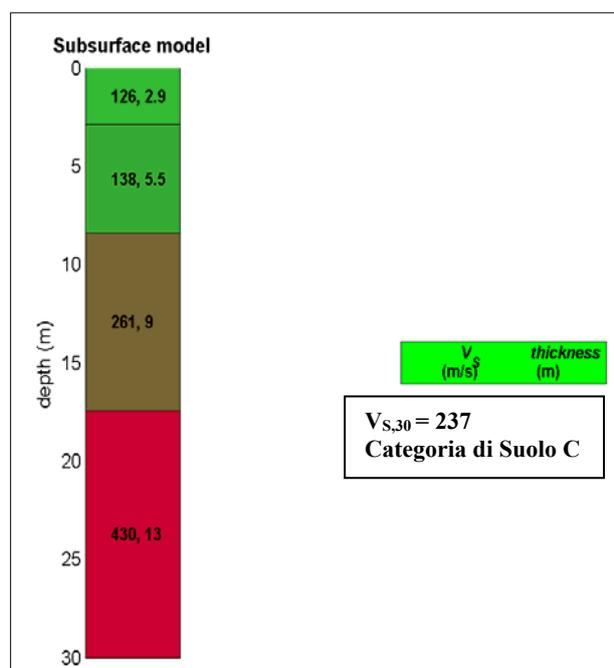
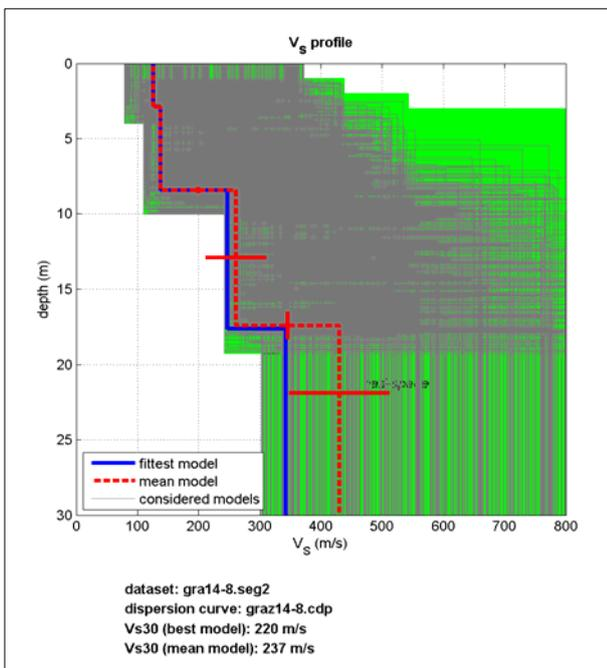
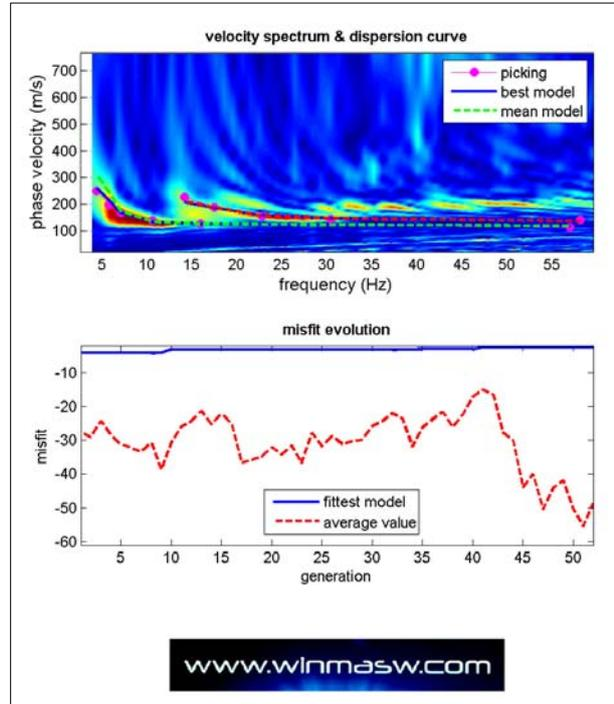
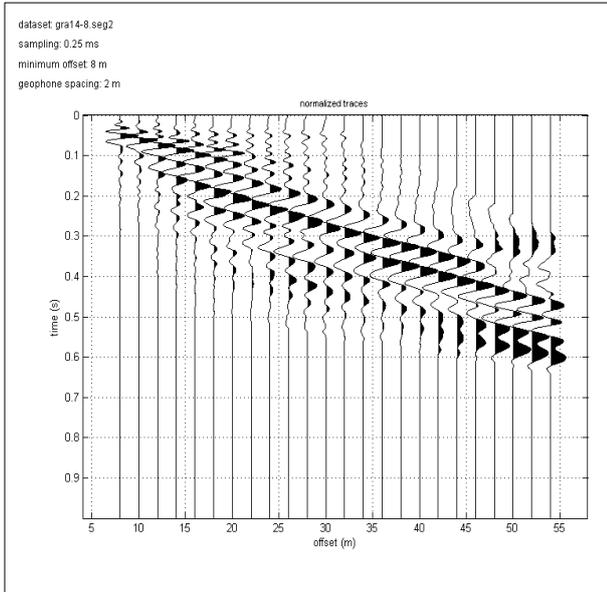


# M.A.S.W.-14

Coordinate  
geografiche

Lon. E 14.071280°

Lat. N 41.062480°



# M.A.S.W.-15



# M.A.S.W.-15

Coordinate  
geografiche

Lon. E 14.074000°

Lat. N 41.077840°

